Basic Engagement Zones

Alexander Von Moll* and Isaac Weintraub[†]
Air Force Research Laboratory, 2210 8th St. WPAFB, OH 45433 USA

I. Introduction

Avigation in threat-laden environments is a fundamental problem for many applications and missions [1, pp. III-1]. For example for a supply airplane to reach its destination in a reasonable time, it may have to fly over or near unfriendly areas containing one or more ground-based enemy defensive assets, which could fire upon the airplane should it come too close. Ideally, the airplane and its crew strives to reach a designated goal as quickly as possible, while avoiding aggressive maneuvers to avoid interception, should one of the defensive assets decide to engage. While there is a wealth of literature concerning navigation in obstacle-laden environments (c.f., e.g., [2]), there is a gap concerning the case when the "obstacles" are not only dynamic but also *adversarial*.

When it comes to modeling adversarial engagements between mobile agents, a common paradigm has been differential games (c.f., e.g., [3]). If a scenario can be described wherein two players have a diametrically opposed objective that can be distilled to a single scalar value, one can formulate a zero-sum differential game. The solution of a differential game may be comprised of the Value function that describes the equilibrium value of the cost/reward as a function of the initial condition as well as the equilibrium control policies for the two players (often, the Nash equilibrium is the desired solution concept). Two particular classes of differential game problems are particularly relevant to the adversarial navigation problem described above: *pursuit-evasion* and *target guarding* (which also appears in the literature as *reach-avoid*). In the former, a Pursuer generally seeks to capture an Evader in minimum time or minimum control effort, while in the latter, a Defender generally seeks to capture an Attacker before the latter is able to reach some target or goal region; many of these problems and the literature surrounding them are described in [4]. However most of these solutions, in themselves, are not well-suited to address the navigation problem. With pursuit-evasion solutions, for example, it's difficult to incorporate objectives for the Evader outside of merely evading without completely changing the problem formulation. Target Guarding solutions, on the other hand, typically delineate where breach or capture can be guaranteed but generally do not account for possible constraints on the Defender.

Some notable and relevant exceptions include the following works. In [5] the authors explicitly formulated a target guarding game with a fixed time limit. This could be seen as a constraint on the Defender's onboard fuel, for example. However, the solution only answers the question of what is the outcome (breach or capture) and equilibrium headings

^{*}Aerospace Engineer

[†]Electronics Engineer, AIAA Senior Member

This paper is based on work performed at the Air Force Research Laboratory (AFRL) *Control Science Center*. Distribution Statement A: Approved for Public Release; Distribution is Unlimited. PA# AFRL-2023-5574.

of the agents as a function of the initial positions assuming that the engagement (i.e., the playout of the differential game) begins immediately. In other words, it does not directly address the strategy of either agent before or after the engagement. Another example is the work in [6]. There, a zero-sum stochastic differential game is formulated in which one player desires to keep the state of the system in the safe set for some specified duration (akin to a range or fuel constraint) while the other desires to cause the system to enter the unsafe set. Like the previous work, this solution describes what the agents should do once the clock starts but does not directly address how the Evader should navigate to avoid (a priori) getting into a situation in which it could lose this game.

In order to begin addressing what may happen before or after an engagement takes place we introduce the following.

Definition 1 (Engagement Zone). Given a Mobile Agent, A, Threat, T, their respective dynamic models, $\dot{\mathbf{x}}_A$, $\dot{\mathbf{x}}_T$, and an Agent strategy, $u_A(t)$, an Engagement Zone (EZ) is a region of the state space in which it is possible for the Threat to neutralize the Mobile Agent if the latter does not deviate from its current strategy.

Note this is just one particular definition for EZ. The interpretation is this: if the Agent remains outside of the EZ associated with a particular Threat that the latter may not have any incentive to actively engage the Agent as 1) neutralization (e.g., capture) cannot be guaranteed and 2) the Agent does not even need to actively maneuver/evade to avoid the Threat. The latter point distinguishes the EZ from the less conservative approach of win/lose regions obtained from solutions of differential games. Navigating near the win/lose region boundary could necessitate an aggressive maneuver by the Agent should the Threat decide to engage.

Some earlier papers by the authors have begun to address navigation around EZs. In [7] the single-Agent, single-EZ navigation problem was introduced. There, path plans were devised for which the Agent avoided entering into the EZ and others which allowed some penetration into the EZ to reduce overall travel time or reach the goal at a specified arrival time. Then the results were extended in [8] to address navigation of a single vehicle around (or through) two EZs. In both of these works, a notional EZ model based on a cardioid shape was assumed. This EZ was not tied to a particular model of the Threat itself. In practice, for a particular Agent and Threat model, one may compute EZs via simulation, in which case the EZ may be data-based and not analytic which could make planning a path more computationally expensive. This paper makes the following two contributions: 1) a set of EZs that are based on first-principle models of the Agent and Threat 2) a direct comparison of EZ-based navigation and path-planning to the nominal approach of circumnavigation.

The remainder of the paper is organized as follows. Sections II and III model the Threat as a Pursuer and a Turret, respectively, and derive the associated EZs. Section IV highlights path planning as a potential application of EZs. Section V concludes the paper.

II. Pursuit-Evasion

A. Basic Pursuit-Evasion Model

In this section, the Threat from Definition 1 is specialized to be a Pursuer. Perhaps the most basic dynamic model to consider for pursuit-evasion is that of both agents moving with simple motion in the two-dimensional plane (i.e., $A, P \in \mathbb{R}^2$). That is, both agents move with constant speeds and have control over their instantaneous heading [9]:

$$\dot{\mathbf{x}} = \begin{bmatrix} \dot{\mathbf{x}}_P \\ \dot{\mathbf{x}}_A \end{bmatrix} = \begin{bmatrix} \dot{x}_P \\ \dot{y}_P \\ \dot{x}_A \\ \dot{y}_A \end{bmatrix} = \begin{bmatrix} v_P \cos \psi_P \\ v_P \sin \psi_P \\ v_A \cos \psi_A \\ v_A \sin \psi_A \end{bmatrix}, \qquad \mathbf{x}(0) = \begin{bmatrix} x_{P_0} \\ y_{P_0} \\ x_{A_0} \\ y_{A_0} \end{bmatrix}$$
(1)

where the Mobile Agent's control is $u_A \equiv \psi_A$. For this scenario, neutralization is said to occur if A comes within $r \ge 0$ distance of P (i.e., A is captured by P):

$$\mathcal{N} = \left\{ \mathbf{x} \mid \overline{AP} \le r \right\},\tag{2}$$

where N is the neutralization set, and the notation \overline{AP} is used to indicate the distance between two points, e.g., A and P. Define the speed ratio of Mobile Agent and Pursuer speeds as $\mu = \frac{v_A}{v_P} > 0$. Note that since the EZ is based on the Mobile Agent implementing zero control capture may be possible, depending on the initial conditions, even when $\mu > 1$. It is common to consider such a pursuit-evasion scenario as-is without any additional constraints. Alternatively, some work has been done on similar scenarios taking place in the presence of obstacles [10], in bounded domains [11], and under a variety of other geometric and integral constraints [12]. This paper considers the Pursuer to be range-limited with maximum range R as in [9]. Thus the Pursuer is capable of reaching any point within the disk of radius R centered at its initial position, and thus its reachability region is

$$\mathcal{R}_{P} = \left\{ (x, y) \mid (x - x_{P_0})^2 + (y - y_{P_0})^2 \le R^2 \right\}. \tag{3}$$

Note that one possible interpretation of the range-limit is that the Pursuer may have arbitrary endurance as long as it stays within R of its initial position. Under this interpretation, the range-limit may represent a maximum communication range or sensing range for some base station located at the Pursuer's initial position. Another interpretation is that the Pursuer may only traverse a total distance R along its trajectory, which does not necessarily preclude the Pursuer from stopping. Based on the constant speed model of the Pursuer, however, stopping would require, e.g., modulating its heading, ψ_P , infinitely fast. In this work, such a maneuver, although mathematically possible, is considered to consume the Pursuer's remaining range at the same rate as if it were moving. Therefore, the range-limit is analogous to

a time-limit – the Pursuer may be equipped with, for example, a solid rocket motor which, once started, has a fixed time at which fuel will run out (barring changes in environmental conditions or changes in various forces experienced along the trajectory).

Remark 1. If the Pursuer has additional, unmodeled dynamics (e.g., a bounded turn rate) then this analysis is conservative.

B. Pursuit-Evasion EZ

Lemma 1. Under the model Eq. (1) if the Mobile Agent, starting from A_0 and moving with ψ_A cannot be neutralized by P under collision course guidance then the point A_0 is outside of the EZ.

Proof. Collision course, wherein the Pursuer takes a straight-line path along the line connecting its initial position to the Mobile Agent's position at the time of neutralization, yields the minimum time trajectory for P to intercept A [9]. Therefore, if the collision course trajectory results in P travelling a distance greater than R, then the Mobile Agent cannot be neutralized under any guidance law. Thus, from Definition 1, the initial position of A must be outside the EZ. \Box

Corollary 1. The boundary of the EZ is the locus of all Mobile Agent initial positions corresponding to neutralization by the Pursuer via a collision course trajectory of length equal to its maximum range, R.

This result is useful in obtaining the boundary of the EZ as follows. Define the quantity $\rho \equiv \overline{P_0 A_0}$ to be the initial distance between the agents resulting in the Pursuer taking a collision course trajectory of length R. Then the Engagement Zone is defined mathematically by

$$\mathcal{Z} = \left\{ A_0 \mid \overline{P_0 A_0} \le \rho(\xi; \mu, R, r) \right\},\tag{4}$$

where ξ , the aspect angle, is the angle the Agent's heading makes with the initial line-of-sight angle. Define a set of coordinate axes (\hat{x}, \hat{y}) whose origin is P_0 in which the \hat{x} vector is aligned with the heading of the Mobile Agent.

Remark 2. This model and the resulting EZ may be the simplest way of directly accounting for the effect of aspect angle and closing speed on the engagement which was the main physical phenomena under investigation in [7].

1. Fast Pursuer

For the case of a fast Pursuer ($\mu \le 1$), the Law of Cosines applied to the triangle $\triangle P_0 E_0 E_f$ may be used to obtain an expression for ρ (see Fig. 1):

$$\rho(\xi;\mu,R,r) = \mu R \left[\cos \xi + \sqrt{\cos^2 \xi - 1 + \frac{(R+r)^2}{\mu^2 R^2}} \right], \qquad \mu \le 1, \ \xi \in [-\pi,\pi].$$
 (5)

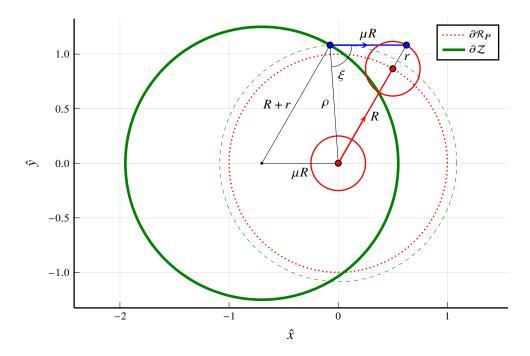


Fig. 1 Range-limited, simple motion pursuit-evasion Engagement Zone for fixed Agent heading and fast Pursuer (speed ratio $\mu = 0.7$) with finite capture radius (r = 0.25) and a maximum range of R = 1.

Fig. 1 shows an example EZ for the fast Pursuer case along with relevant geometry. The symbol ∂ is used to denote the boundary of a set or region.

The paper by the authors [7] contains an expression for an EZ that is similar to Eq. (5) but is not based on a particular model of the engagement between the Mobile Agent and the Threat. That expression (with changed notation) is

$$\tilde{\rho} = \frac{\cos \xi + 1}{2} \left(\tilde{\rho}_{\text{max}} - \tilde{\rho}_{\text{min}} \right) + \rho_{\text{min}} \tag{6}$$

where $\tilde{\rho}_{max} \equiv \tilde{\rho}(\xi = 0)$ and $\tilde{\rho}_{min} \equiv \tilde{\rho}(\xi = \pi)$. The two models for the distance of the EZ boundary from the Threat's initial position may be compared by setting $\tilde{\rho}_{max} = \max_{\xi} \rho = (1 + \mu) R + r$ and $\tilde{\rho}_{min} = \min_{\xi} \rho = (1 - \mu) R + r$. Fig. 2 shows a comparison of Eqs. (5) and (6) for a variety of $\mu < 1$. Note that the biggest deviation between the two models occurs for higher μ and for aspect angles near the center of the domain $|\xi| \in [0, \pi]$.

This section is focused on the particular interpretation of the EZ that is based on fixing ψ_A and varying ξ to construct the region Z. Another valid interpretation of the EZ is based on fixing ξ and varying ψ_A . The same geometry depicted in Fig. 1 applies for the example shown. Based on Eq. (5) it is clear that if ξ is held constant ρ is constant as it does not depend directly on ψ_A . Thus, the EZ for a fixed aspect angle is a circle centered at P_0 , as shown by the dashed green circle in Fig. 1. These two interpretations of the EZ boundary yield the same A_0 for the points corresponding to the ξ and ψ_A values used.

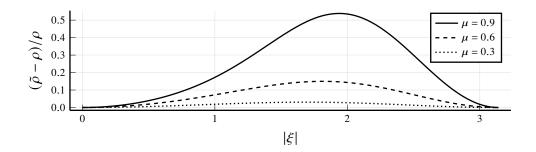


Fig. 2 Comparison of the Pursuit-Evasion EZ model presented in this paper with a previously developed generic EZ model from [7].

2. Slow Pursuer

When the Pursuer is relatively slow ($\mu > 1$) then there are aspect angles (ξ values) for which neutralization is possible only if the Mobile Agent started on or within the capture disk of the Pursuer. This is because of the fact that in order for the Pursuer to move and neutralize the Mobile Agent their separation distance must be non-increasing at the time of neutralization. Thus the optimal Pursuer heading must be $\cos \psi_P^* \le \cos^{-1} \frac{1}{\mu}$. This is akin to the Usable Part of the terminal surface in the verbiage of Isaacs [3]. An analogous result appears in the related scenario covered in [13] in which this condition is used to delineate the positions from which a slow Observer may establish contact with a fast Target. The locus of initial Mobile Agent positions corresponding to collision course with $\psi_P^* = \cos^{-1} \frac{1}{\mu}$ (with the Pursuer travelling R distance or less) forms a portion of the EZ boundary. From the Law of Sines, the Pursuer's travel distance may be expressed as

$$\overline{P_0 P_f} = \frac{r \sin(\xi + \psi_P)}{\mu \sin \xi - \sin(\xi + \psi_P)}.$$
 (7)

Invoking the Law of Sines once more and substituting in the above with $\psi_P = \cos^{-1} \frac{1}{\mu}$ gives

$$\rho(\xi; \mu, R, r) = \frac{r\sqrt{\mu^2 - 1}}{\mu \sin|\xi| - \sin\left(|\xi| + \cos^{-1}\frac{1}{\mu}\right)}.$$
 (8)

It can be verified that the aspect angle which satisfies both Eqs. (5) and (8) is

$$\xi_c = \pm \sin\left(\frac{(R+r)\sqrt{\mu^2 - 1}}{\mu R\sqrt{\mu^2 - 1 + \frac{r^2}{R^2}}}\right). \tag{9}$$

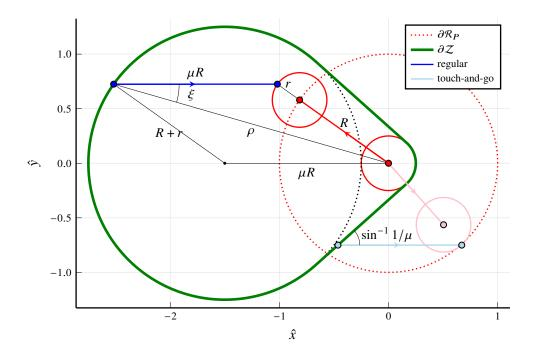


Fig. 3 Range-limited, simple motion pursuit-evasion Engagement Zone for fixed Agent heading and slow Pursuer (speed ratio $\mu=1.5$) with finite capture radius (r=0.25) and a maximum range of R=1. Two example trajectories are shown: (blue/red) the Agent starts on the boundary of the EZ wherein the capture configuration is general, and (light blue/pink) the Agent starts on the EZ boundary wherein the Pursuer-Agent distance rate is zero at capture.

Of course, the last possible ξ value in this family of trajectories corresponds to the one where $\overline{P_0P_f}=0$ which gives $\xi_{\max}=\pi-\cos^{-1}\frac{1}{\mu}$. Finally, the complete expression for ρ in the case of a slow Pursuer is given by

$$\rho(\xi; \mu, R, r) = \begin{cases} \mu R \left[\cos \xi + \sqrt{\cos^2 \xi - 1 + \frac{(R+r)^2}{\mu^2 R^2}} \right] & \text{if } |\xi| \in [0, \xi_c] \\ \frac{r \sqrt{\mu^2 - 1}}{\mu \sin|\xi| - \sin\left(|\xi| + \cos^{-1} \frac{1}{\mu}\right)} & \text{if } |\xi| \in \left(\xi_c, \pi - \cos^{-1} \frac{1}{\mu}\right], \qquad \mu > 1, \ \xi \in [-\pi, \pi]. \end{cases}$$
(10)
$$r \qquad \text{otherwise}$$

Fig. 3 shows an example for the slow Pursuer case along with relevant geometry.

III. Turret-Evasion

A. Basic Turret Model

In this section, the Threat from Definition 1 is specialized to be a Turret, denoted by T. The Turret is a stationary agent with a look angle, θ , bounded turn rate, $\omega \in [-\bar{\omega}, \bar{\omega}]$, and finite range, R. As in the previous section, the Mobile Agent, moves with constant speed and controls its instantaneous heading. A similar model has been used, e.g.,

in [14-16]. The kinematics of the system in polar form are

$$\dot{\mathbf{x}} = \begin{bmatrix} \dot{\mathbf{x}}_T \\ \dot{\mathbf{x}}_A \end{bmatrix} = \begin{bmatrix} \dot{\theta} \\ \dot{x}_A \\ \dot{y}_A \end{bmatrix} = \begin{bmatrix} \omega \\ v_A \cos \psi_A \\ v_A \sin \psi_A \end{bmatrix}, \qquad \dot{\mathbf{x}}(0) = \begin{bmatrix} \theta_0 \\ x_{A_0} \\ y_{A_0} \end{bmatrix}$$
(11)

where, again, the Mobile Agent's control is $u_A \equiv \psi_A$. Neutralization is said to occur if $\cos \theta = \frac{x_A}{AT}$, $\sin \theta = \frac{y_A}{AT}$, and $\overline{AT} \leq R$. Define the ratio of the Mobile Agent's speed and Turret's maximum turn rate as $\mu = \frac{v_A}{\omega}$. Note that, without the range constraint on the Turret that neutralization is possible from any initial condition (eventually). Similar to the range-limited Pursuer considered in the previous section, all the points within a distance of R from the T are considered to be reachable by the Turret, i.e.,

$$\mathcal{R}_T = \left\{ (x, y) \mid (x - x_T)^2 + (y - y_T)^2 \le R \right\}. \tag{12}$$

B. Turret EZ

The EZ constructed for the turret-evasion model is fundamentally different from the one constructed for the Pursuit-Evasion model in the previous section. That is due to the fact that in the former it was assumed that P was removed from the scenario once its range/fuel had been exhausted, whereas here the Turret is always "active" even if it is not moving. For example, if the Mobile Agent begins very far away and is aimed at the Turret's position it will eventually collide with the Turret's beam thereby becoming neutralized. Based on Definition 1, that point, no matter how far away, is considered to be in the EZ. Therefore, the construction of the turret-evasion EZ is only based upon terminal Agent positions which are exiting the Turret's reachable set, \mathcal{R}_T (i.e., the right half-circle in the (\hat{x}, \hat{y}) coordinate system). For a particular terminal Agent position, A_f , it is assumed that T turned in the shortest direction to align with the Agent. Define the angle traversed by the Turret during an engagement as γ , thus from this assumption $\gamma \in [-\pi, \pi]$. Moreover, because only those A_f positions which are exiting \mathcal{R}_T matter the range for γ is even further restricted:

$$\gamma \in \begin{cases}
\left[-\frac{\pi}{2} - \theta_{0}, 0 \right] \cup \left[0, \frac{\pi}{2} - \theta_{0} \right] & \text{if } \cos \theta_{0} > 0 \\
\left[-\pi, \frac{\pi}{2} - \theta_{0} \right] \cup \left[\frac{3\pi}{2} - \theta_{0}, \pi \right] & \text{if } \cos \theta_{0} < 0, \sin \theta_{0} > 0 \\
\left[-\pi, -\frac{3\pi}{2} - \theta_{0} \right] \cup \left[-\frac{\pi}{2} - \theta_{0}, \pi \right] & \text{if } \cos \theta_{0} < 0, \sin \theta_{0} < 0
\end{cases} \tag{13}$$

This range for γ gives results in the final Turret look angle to be in the range $\theta_f \in [-\pi/2, \pi/2]$.

Proposition 1. Under the model Eq. (11) the most limiting scenario (in terms of initial Agent positions, A_0) is when T turns at its maximum angular speed and neutralizes A exactly when it is exiting \mathcal{R}_T , i.e., $\cos \theta_f = \frac{x_{A_f}}{R}$ and $\sin \theta_f = \frac{y_{A_f}}{R}$

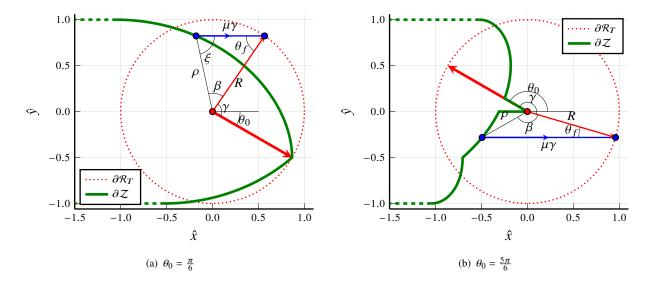


Fig. 4 Range-limited turret-evasion Engagement Zone for fixed Agent heading and Turret (speed ratio $\mu = 0.5$) with maximum range of R = 1.

where $\theta_f \equiv \theta_0 + \gamma$.

IV. Application to Path Planning

One possible application of these results is to plan paths which stay outside of the EZ. Perhaps the most basic instantiation of such a scenario is to specify initial and goal positions for a vehicle, place a range-limited Pursuer in between, and specify a desire for the vehicle to reach the goal position in minimum time. This usage of the EZ was the subject of [7, 8], although, in the former, considerations for acceptance of some entry into the EZ were included. Mathematically speaking, we wish to solve the following problem:

min
$$\psi(t)$$
 t_f subject to $\mathbf{x}_A(0) = \begin{bmatrix} x_{A_0} & y_{A_0} \end{bmatrix}^\top$, $\mathbf{x}_A(t_f) = \begin{bmatrix} x_{A_f} & y_{A_f} \end{bmatrix}^\top$, $(\mathbf{x}_A(t), \psi(t)) \notin \mathcal{Z}$, $\forall t \in [0, t_f]$,

where Z is given by Eq. (4). Note that the instantaneous EZ shape depends on the Agent's position as well as its heading. Eq. (14) is solved by first discretizing the trajectory and then solving via a nonlinear program. Specifically, even collocation is used (wherein the path constraint of staying outside the EZ is imposed at the discrete nodes) and the Ipopt solver [17] is used within the JuMP package [18] for the Julia programming language.

In order to illustrate some of the potential benefits of the EZ-based path planning approach several circumnavigation-

Table 1 Circumnavigation Trajectories

Label	Ŕ	Time	EZ % difference
Reach	R + r	7.46	-1.61%
Worst	$(1+\mu)R+r$	8.44	-13.0%
Apol	$(1-\mu)R+r$	7.04	4.32%

based nominal trajectories are described in the following. Each circumnavigation-based trajectory has an associated circle, centered on P with a particular radius, which the Agent navigates around in minimum time. In particular, the Agent heads from its initial position towards the tangent on the associated circle, remains on the circle for some portion of its trajectory, and then departs the circle tangentially to reach the specified goal location. Therefore, the associated travel time is given by

$$t_f^{\bigcirc} = \frac{1}{\mu} \left(\sqrt{\overline{PA_0} - \hat{R}^2} + \sqrt{\overline{PA_f} - \hat{R}^2} + \hat{R} |\theta_2 - \theta_1| \right), \tag{15}$$

where \hat{R} is the radius of the circle and θ_1 , θ_2 are given by

$$\theta_1 = \operatorname{atan2}\left(y_{A_0}, \ x_{A_0}\right) - \cos^{-1}\left(\frac{\hat{R}}{\overline{PA_0}}\right), \qquad \theta_2 = \operatorname{atan2}\left(y_{A_f}, \ x_{A_f}\right) + \cos^{-1}\left(\frac{\hat{R}}{\overline{PA_f}}\right), \tag{16}$$

where atan2 is the two-argument inverse tangent function. Three different circumnavigation radii are considered and summarized in Table 1. The last column in the table gives the improvement (negative) or loss (positive) of the EZ-based path plan w.r.t. the associated circumnavigation path plan in terms of time, i.e.,

EZ % difference =
$$\left(\frac{t_f^{\text{EZ}} - t_f^{\bigcirc}}{t_f^{\bigcirc}}\right) \cdot 100.$$
 (17)

The trajectories are shown in Fig. 5.

The circumnavigation trajectory labeled *Reach* is based on navigating around the circle corresponding to the reachable region of P accounting for its capture radius, i.e. the capturability region, hence $\hat{R} = R + r$. If the Agent follows this trajectory it need not react to Pursuer if the latter were to begin moving since capture is not possible for any of the points along the trajectory (depending on whether the boundary of the capturability region is considered capture or not). The EZ-based path plan results in a time savings of 1.61% w.r.t. this path plan due to the fact that the former passes through the capturability region. For those points inside said region, if P were to begin moving A would be guaranteed to exit the region before capture could occur simply by maintaining its heading (by way of these points being outside the EZ). Thus P has little to no incentive to begin moving in the first place.

Next, the circumnavigation trajectory labeled *Worst* is based on the distance A would have to be from P such that if A were heading directly to P when the latter began moving that A would just barely avoid capture, hence $\hat{R} = (1 + \mu)R + r$.

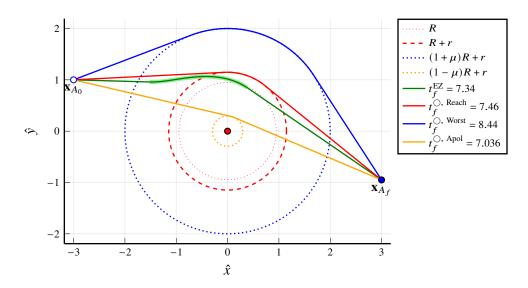


Fig. 5 Example path planning problem with $\mu=0.9$, r=0.2, and $R=\frac{2-r}{\mu+1}\approx0.95$, roughly corresponding to the example in [7, Fig. 4]. The highlighted portion of the green EZ trajectory indicates activation of the constraint, i.e., $(\mathbf{x}_A(t), \psi(t)) \in \partial \mathcal{Z}$.

This trajectory is overly conservative because at no point along the trajectory is A ever pointed towards P. Nonetheless, this trajectory may be employed in practice due to the relative ease in estimating this worst-case distance as opposed to computing a more realistic EZ shape (e.g., in higher fidelity scenarios where the EZ can only be computed via a computationally expensive numerical procedure). Additionally, safety is guaranteed *irrespective* of the Agent's heading. This is in contrast with the *Reach* trajectory since the Agent's heading *must* point tangentially or outside the capturability region when it is on the boundary. The EZ-based path plan results in a time savings of 13% w.r.t. this path plan.

Finally, the circumnavigation trajectory labeled Apol is based on the distance A would have to be from P such that A could just barely escape from P, hence $\hat{R} = (1 - \mu)R + r$. This condition is described in detail in [9]. Navigating along this trajectory is inherently riskier as it may require A to perform an extreme maneuver in order to avoid being captured by P (unlike any of the other trajectories considered). In fact, when A's position is such that $\overline{AP} = (1 - \mu)R + r$ there is only one heading which can guarantee escape: heading directly away from P. Depending on where A is located when P begins moving, performing this evasive maneuver could lengthen A's trajectory considerably. This is a high price to pay considering that the EZ-based path plan is only 4.32% longer. The degree of lengthening that the Pursuer can achieve on the Evader's path is out of the scope of this study but will be considered in future work. One instance of that problem has been considered, for example, in [19].

V. Conclusion

This paper has established a more formal definition for an Engagement Zone and derived some basic EZs associated with fundamental engagement models associated with pursuit-evasion and turret-evasion. The basic EZs presented in

this paper capture the most salient aspects of the Pursuer-Agent and Turret-Agent engagements: namely the geometry of the aspect angle and the relative differences in capability (i.e., maximum speeds, range, etc.). One of the main advantages of utilizing EZs for path planning is that they encode an overall desire for Agent to go *somewhere* without requiring an aggressive maneuver or active evasion should the Pursuer or Turret begin its pursuit. It was shown that there is some advantage in terms of time savings in EZ-based navigation around a single range-limited Pursuer as compared with circumnavigating the capturability region. Future work will focus on investigating worst-case path lengthening in the event that the Threat decides to engage with the Agent while it is *en route*.

References

- [1] Scott, K. D., "Countering Air and Missile Threats," Tech. rep., Joint Chiefs of Staff, United States of America, 2017.
- [2] Patle, B., Babu L, G., Pandey, A., Parhi, D., and Jagadeesh, A., "A review: On path planning strategies for navigation of mobile robot," *Defence Technology*, Vol. 15, 2019, pp. 582–606. https://doi.org/10.1016/j.dt.2019.04.011.
- [3] Isaacs, R., Differential Games: A Mathematical Theory with Applications to Optimization, Control and Warfare, Wiley, New York, 1965.
- [4] Weintraub, I. E., Pachter, M., and Garcia, E., "An Introduction to Pursuit-evasion Differential Games," 2020 American Control Conference (ACC), IEEE, Denver, CO, USA, 2020, pp. 1049–1066. https://doi.org/10.23919/acc45564.2020.9147205.
- [5] Chen, X., Yu, J., Yang, D., and Niu, K., "A geometric approach to reach-avoid games with time limits," *IET Control Theory & Applications*, 2022. https://doi.org/10.1049/cth2.12374.
- [6] Patil, A., Zhou, Y., Fridovich-Keil, D., and Tanaka, T., "Risk-Minimizing Two-Player Zero-Sum Stochastic Differential Game via Path Integral Control," 2023.
- [7] Weintraub, I. E., Von Moll, A., Carrizales, C., Hanlon, N., and Fuchs, Z., "An Optimal Engagement Zone Avoidance Scenario in 2-D," *Scitech*, AIAA, San Diego, 2022. https://doi.org/10.2514/6.2022-1587.
- [8] Dillon, P. M., Zollars, M. D., Weintraub, I. E., and Von Moll, A., "Optimal Trajectories for Aircraft Avoidance of Multiple Weapon Engagement Zones," *Journal of Aerospace Information Systems*, Vol. 20, 2023, pp. 520–525. https://doi.org/10.2514/1.I011224.
- [9] Weintraub, I., Von Moll, A., and Pachter, M., "Range-Limited Pursuit-Evasion," 2023 National Aerospace and Electronics Conference (NAECON), Dayton, OH, 2023. Accepted.
- [10] Oyler, D. W., Kabamba, P. T., and Girard, A. R., "Pursuit-evasion games in the presence of obstacles," *Automatica*, Vol. 65, 2016, pp. 1–11. https://doi.org/10.1016/j.automatica.2015.11.018.
- [11] Zhou, Z., Zhang, W., Ding, J., Huang, H., Stipanović, D. M., and Tomlin, C. J., "Cooperative pursuit with Voronoi partitions," *Automatica*, Vol. 72, 2016, pp. 64–72. https://doi.org/10.1016/j.automatica.2016.05.007.

- [12] Ibragimov, G. I., "A game of optimal pursuit of one object by several," *Journal of Applied Mathematics and Mechanics*, Vol. 62, 1998, pp. 187–192. https://doi.org/10.1016/S0021-8928(98)00024-0.
- [13] Weintraub, I., Von Moll, A., Garcia, E., Casbeer, D., and Pachter, M., "Surveillance of a Faster Fixed-Course Target," *Transactions on Aerospace & Electronic Systems*, 2023. https://doi.org/10.1109/TAES.2023.3237129, none.
- [14] Von Moll, A., Fuchs, Z., Shishika, D., Maity, D., Dorothy, M., and Pachter, M., "Turret Escape Differential Game," *Journal of Dynamics and Games*, 2023. https://doi.org/10.3934/jdg.2023012, presented at the 19th ISDG.
- [15] Galyaev, A. A., and Maslov, E. P., "Evading a rotating detection zone on a plane," *Journal of Computer and Systems Sciences International*, Vol. 52, 2013, pp. 377–385. https://doi.org/10.1134/s1064230713030076.
- [16] Ivanov, M., and Maslov, E., "A problem of avoidance of a rotating segment," *Computers & Mathematics with Applications*, Vol. 26, No. 6, 1993, pp. 67–75. https://doi.org/10.1016/0898-1221(93)90118-F.
- [17] Wächter, A., and Biegler, L. T., "On the implementation of an interior-point filter line-search algorithm for large-scale nonlinear programming," *Mathematical Programming*, Vol. 106, 2006, pp. 25–57. https://doi.org/10.1007/s10107-004-0559-y.
- [18] Lubin, M., Dowson, O., Garcia, J. D., Huchette, J., Legat, B., and Vielma, J. P., "JuMP 1.0: Recent improvements to a modeling language for mathematical optimization," *Mathematical Programming Computation*, 2023. https://doi.org/10.1007/s12532-023-00239-3.
- [19] Zhang, Y., Zhang, P., Wang, X., Song, F., Li, C., and Hao, J., "An open loop Stackelberg solution to optimal strategy for UAV pursuit-evasion game," *Aerospace Science and Technology*, Vol. 129, 2022, p. 107840. https://doi.org/10.1016/j.ast.2022.107840.